
Scientific Capacity Building for Climate Impact and Vulnerability Assessments (SCBCIA)

FINAL REPORT

"Increasing capacity of Local Scientists for Climate Change Impact and Vulnerability Assessments on the Indonesia Archipelagos: Training in In-Situ/Satellite Sealevel Measurements" (CIA2009-04-Gaol)





Making a Difference

Scientific Capacity Building & Enhancement for Sustainable Development in Developing Countries



Marine Science & Tech. Department Bogor Agricultural Univ. Colorado Center for Astodynamics Research, Colorado Univ. National Coordinating Agency for Surveys and Mapping National Agency for Aerospace and Atmospheric

Project Reference Number: CIA2009-04-Gaol Final Report submitted to APN

PROJECT LEADER Dr. Jonson Lumban Gaol

Department of Marine Science and Technology Bogor Agricultural University Bogor, Indonesia

PROJECT COLLABORATORS

Dr. Jonson Lumban Gaol, Department of Marine Science and Technology, Bogor Agricultural University. Indonesia, jonsonrt@yahoo.com

Dr. Robert R. Leben, Colorado Center for Astrodynamics (CCAR), Colorado Univ. USA, <u>leben@colorado.edu</u>

Dr. Parluhutan Manurung, National Coordinating Agency for Surveys and Mapping, Indonesia, <u>parluhutan@bakosurtanal.go.id</u>

Dr. Bidawi Hasyim, National Agency for Aerospace and Atmospheric, Indonesia, bidawi h@cbn.co.id

PAGE LEFT INTENTIONALLY BLANK

OVERVIEW OF PROJECT WORK AND OUTCOMES

Non-technical summary

This Project consists of training and workshop activities designed to enhance the capabilities of young scientists in Indonesia in terms of processing and analysis sea level data from both in-situ and satellite in time series. Each participant trained to analyze the trend of sea level rise (SLR) in the area of each participant. Furthermore, sea level data used for analyzing and simulating coastal inundation due to sea levels rise 20 to 50 years in the future and also analyze the vulnerability of the coast due to SLR. Trainees conduct a case study the impact of SLR on coastal inundation. The workshop involves training participants and policy makers to equate perceptions and to discuss adaptation and mitigation activities to overcome SLR. After the training and workshop, the participant from local institution has also planned adaptation activities such as mangrove planting project in 2011 and prevent reduce of erosion due to SLR, collaborated with committee of APN-CIA2009-04-Gaol.

Objectives

The main objectives of the project were:

- 1. To raise awareness of Indonesian local scientists and policy makers on the SLR impacts in coastal zone.
- 2. To enhance the capability of Indonesian local scientists to process and analysis of SLR data and its impact on coastal vulnerability in local area.
- 3. To equate the perception among Indonesian scientists and policy makers on the SLR impacts in coastal zone for planning the mitigation and adaptation activities.

Amount received and number years supported

The Grant awarded to this project was: US\$ 28,500 for 1 Year 2009/2010

Activity undertaken

- 1. To invite the training and workshop participants from all over Indonesia.
- 2. Preparing training activities by inviting instructors and developing training modules.
- 3. Organization of a 10-day training in In-Situ/Satellite SLR Measurement.
- 4. Organization of a 3-day workshop Climate change impact on coastal zones and fisheries.
- 5. Conducting research on the impact of SLR on coastal zone.
- 6. Dissemination impacts of SLR in Indonesia with a presentation of activities by the APN CIA2009-04-Gaol at national and international symposium.
- 7. Preparation of training and workshop proceedings.

Results

1. It has trained approximately 30 Indonesia local scientists who are able to process SLR from satellite imagery/in-situ and analyze the inundation areas and the vulnerability of coastal zone due to SLR.

- 2. Training module of data processing and analysis coastal vulnerability index using Geographical Information System (GIS).
- 3. Training activities for 10 days has been conducted well with involving 10 lecturers, 10 instructors and 30 participants.
- 4. Proceedings consisted of papers of the case studies on the impact of SLR in some places in Indonesia.
- 5. A 3-day workshop has been organized to discuss the impact of global climate change on coastal zone and fisheries with invited national policy makers who have responsibility on mitigation and adaptation to climate change.

Relevance to APN's Science and Policy Agenda

The project is in line with APN's Third Strategic Plan as it encompasses the evaluation of coastal and marine changes in South East Asia resulting from global warming. One focus of the SCBCIA program is to improve scientific capabilities to assess the impact and vulnerability to climate change area to reduce risks especially in developing countries like Indonesia. Global warming caused negative impacts on coastal communities and small islands. Therefore, this training is very important to improve the scientific capability of Indonesian young scientists.

Indonesia as an archipelagic country with a great distance between islands consists of 33 province, where the scientific capabilities of each local community is different. Through the training of participants representing 33 provinces in Indonesia will ensure equitable distribution and increase the scientific capabilities particularly to examine the impact and vulnerability of climate change on coastal area. Furthermore they are able to choose adaptation strategies to reduce the risk. The project increased capacity building for sea level is a part of various international programs such as the World Climate Research Program, Intergovernmental Oceanographic Commission and the Global Sea Level Observing System. In these programs, Indonesian institutions such as BAKOSURTANAL also play an active role.

Self evaluation

This project has been executed according to our plan. Based on a questionnaire that have distributed to participants, all of them were satisfied with the training materials that have been gave by instructors. Generally, before the training the participants don't know how to determine the trend of SLR from in situ and satellites data. Through this training they have been able to determine the trend of SLR in certain areas, particularly from satellite data. After the training, the participants also were able to analyze the inundation areas and the coastal vulnerability with Geographic Information System analysis. The result of the training and workshop have presented in International and national symposium.

Potential for further work

This Project is an embryonic network of Indonesian young researchers in particular to assess the impact of climate change in all parts of Indonesia. Each trainee is required to study the impact and vulnerability assessment of SLR in the coastal area of each participant. The results have presented at a workshop which attended by policy makers so that the results of this study can be followed up to make a more precise policy. The participants are expected to be a motivator for civilian communities aware of the impact and vulnerability their region to climate change

so that people will be more careful and keep the environment act to reduce climate change impacts.

At the workshop, invited speakers from government agencies such as the Ministry of Marine Affairs and Fisheries of Indonesia (MAFI), Meteorology Climatology and Geophysical Agency of Indonesia (MCGA), Indonesia Institute of Science (IIS), and Indonesia Climate Change Trust Fund (ICCTF), the National Development Planning Agency have presented a program on climate change mitigation and adaptation. MAFI had planned mitigation and adaptation projects, particularly for coastal areas with programs such as planting mangroves, building houses on stilts to residents on the beach where local governments can be involved in this project. MCGA will develop a program to provide information specifically for the maritime climate. IIS planned research program with the topic of global climate change impact studies on the vulnerability of coastal and fisheries. ICCTF provides an opportunity to finance mitigation and adaptation field of marine and fisheries activities.

The result of the workshop indicated the same perception of the participants and policy makers to give more attention to adaptation and mitigation of global climate change impacts, particularly impacts of SLR on coastal and fisheries activities. Some local government has also planned mangrove planting project in the coastal region in collaboration with the project committee APN (SCBIA-2009-Gaol).

Publications/Presentations

- Gaol J.L., R.I Arhatin, N.M.Natih, A.W. Rusdiastuti, R. Pasaribu. Sea Level Rise and Its Impact on Indonesian Coastal Area. In Proceedings National Marine and Fisheries Symposium, Jakarta 3-4 December 2010.
- Gaol J.L, R.R. Leben, P. Manurung, B. Hasyim. Increasing Capacity of Local Scientists for Climate Change Impact & Vulnerability Assessment on Indonesia Archipelagos: Training in In-Situ/Satellite Sea Level Measurement. Poster Presentation. MST Workshop. Bogor-Indonesia & PORSEC Taiwan.
- Leben, R. R and J. L. Gaol. Training Workshop on Vulnerability Assessment of The Indonesian Archipelago to Climate Change. Presented at 2010 Ocean Surface Topography Science Team (OST-ST) Meeting in Lisbon Portugal.

Acknowledgments

We would like to thank collaborators institute and all local government insitution for supporting transportation costs of training participants. We also thank the excellent scholarship program Beasiswa Unggulan" the Ministry of National Education Indonesia, and NASA, ESA, and JAXA, AVISO, and Colorado University that provides access to satellite altimeter data and ASTER.

TECHNICAL REPORT

Preface

Indonesia has 1,700 islands and predicted more than 2000 small islands will be lost due to the SLR (SLR) impact. Therefore, monitoring of SLR in Indonesia coastal waters is very important for assessing the impact on coastal area. The objective of project is to enhance the knowledge of Indonesian scientist for SLR monitoring and coastal vulnerability analysis. Our activities focused on the training in in-situ and satellite SLR measurement, field study and workshop. To undertake the project, scientist and policy makers from Indonesia, and USA, and Japan have collaborated. The project has trained Indonesian local scientists and conducted research in local area.

Table of Contents

1. Introduction	
1.1 Background Information	7
1.2 Scientific Significant	
1.3 Objective	7
2. Methodology	8
2.1 In-Situ Sea Level Data	8
2.2 Satellite Sea Level Data	8
2.3 Coastal Inundation and Vulnerability Analysis using GIS	
3. Result & Discussion	8
3.1 Training Activities	8
3.2 Field Study in each area of participant	25
3.2 Workshop Activities	26
4. Conclusion	27
5. Future Direction	27
Reference	28
Appendices	29

1. Introduction

1.1 Background Information

Indonesia is an archipelagic country consisting of nearly 17,000 islands with a total coast line length exceeding of 81,000 km. The country borders two oceans with the sea water flows from Pacific to Indian Ocean passing the archipelago via the so called Indonesian water through flow. Indonesian sea waters have large variations of tidal regime, strong tides, and sea level rise (SLR) (Manurung, 2004). Ministry of Fisheries and Marine Affair of Indonesia predicted that more than 2000 small islands will be lost due to the impact of SLR. SLR is one of the impacts of global warming and will cause inundation of many small islands and coastal in Indonesia (BAAPENAS, 2010). Therefore, these islands will suffer from SLR evidence.

Meanwhile, capacity of human resources and public awareness of SLR is still low. For example, a household survey was carried out to determine the awareness level of farmer on SLR and its effect on the agricultural lands in South Kalimantan showed that only 35 percent of farmers are aware of the impact of SLR (Saidy and Aziz, 2009). Therefore, measurement SLR, assessing its effect and possibly mitigating and adapting in coastal areas is very important for Indonesia country.

1.2 Scientific significance

Indonesia is a developing country still lacks facilities, human resources and technology, specifically in the field of sea level measurement and GIS analysis for assessing coastal vulnerability of SLR. However, the distribution of the existing National Sea Level Monitoring Network consisting of 60 stations is considered less adequate to represent a better understanding of tidal characteristics and sea level along the country coast line. Assuming one tidal station represent for a tidal regime of about 100 km coast line length, an idealistic number of permanent tidal stations for the whole country should be simply consisted of about 810 stations (Manurung, 2004).

Considering the difficulties to obtain SLR from in situ measurement which is expensive, remote sensing method is a good choice for estimating SLR. Therefore, we propose training and workshops to improve the scientific capability of young Indonesian scientists to measure and assess the impact SLR and vulnerability of coastal areas due to SLR.

1.3 Objective

The main objective of the project is to enhance the capacity of Indonesia local scientists and to raise the policy maker's awareness on SLR impacts in coastal zone and human activities. This objective is achieved through the training of SLR satellite data processing and analysis of coastal vulnerability to SLR, field studies and workshops with invited policy makers and relevant agencies. Through this workshop, the policy makers are expected to plan mitigation and adaptation activities to anticipate SLR.

2. Methodology

The project is conducted for one year, divided into three stages i.e., training activities, field studies and workshops. Training activities carried out during 8 days, field studies during 4 months at each location of participant, and 3-day workshop.

Training is done by inviting young scientists from related institutions and university that represent the entire Indonesian archipelago. Preparation of training we invited two lecturers from the University of Colorado, USA and University of Hokkaido Japan, as well as 10 lecturer from Indonesia, and 10 instructors. For the activity of training, it was prepared training module of the satellite SLR data processing, module of analysis of coastal inundation, and module of coastal vulnerability by using Geographic Information System.

2.1 In-Situ Sea Level Data

For this training we used tide data obtained from Coordinating Agency for Surveys and Mapping, Indonesia (BAKOSURTANAL). Participants were trained how to obtain and analyze tide data and calculated SLR using Tide Analysis and Prediction Software which have been developed BAKOSURTANAL.

2.2 Sea level data from Satellite

Sea Level data processing of satellite used altimeter data from AVISO and CCAR (1993-200). Those data were processed and analyzed by using Matlab software which has been prepared by Dr. Robert Leben for Training Modules.

2.3 Coastal Inundation and Vulnerability analysis using GIS

Coastal inundation analysis was used to map the coastal inundation area due to SLR 20-50 year later. A coastal vulnerability index (CVI) was used to map the relative vulnerability of the coast to future SLR. The CVI ranks the following in terms of their physical contribution to SLR related coastal change: geomorphology, regional coastal slope, rate of relative sea-level rise, historical shoreline change rates, mean tidal range and mean significant wave height (Gornizt *et al.*, 1994). Processing and analyzing data for coastal inundation and vulnerability were prepared in Training Module.

3. Results & Discussion

Training activities, field studies and workshops have been conducted and the results will be explained as follows:

3.1. Training Activities

(a) Class/Lecture

The training was opened by Prof. Bonar P. Pasaribu as a representation of Marine Science and Technology Department, Bogor Agriculture University, Indonesia. In the first day, 17 May 2010, the training addressed various

presentation topics related to SLR. The schedule of the lectures are given in the appendix and at <u>www.apncia2009gaol.com</u>. All ppt's of the lectures can be downloaded. Here we give a short characterization of the contents of lectures.

1. Dr. Alan Koropitan (Department of Marine science Technology, Bogor Agricultural Univ.)

Title: Climate Change: Before, Now and Then.

This presentation describes the climate change reality, how do we deal with future climate? Have we prepared with a variety of shocks that occurred in the climate system? (facts of current and future scenarios, smooth and abrupt changes). The lecture also described an example case study about the effect of climate change on the condition of Java Sea waters.

- Dr. Parluhutan Manurung Title : Sea Level Monitoring In Indonesia. This lecture explained the Sea Level Dynamics, Tidal Description, How to observe sea level?, About Indonesian Sea Level Network, InaTEWS, Sea Level Change, Other Applications. Exercise: Sea Level Data Processing.
- 3. Dr. Ivonne M. Rajawane (Oceanography Study Program, Bandung Institute Technology)

Title: Vulnerability Assessment due to Sea Level Rises

This lecture described the definition of vulnerability, Risk and Hazard, Exposure, Sensitivity, Adaptation and Capacity, Resilience, Socioeconomic impact SLR, Adaptation Method, and Example Approach to Adaptation Measurement.

4. Dr. Bisman Nababan (Department of Marine Science Technology, Bogor Agri. Univ.)

Title: Coastal Classification Geomorphology using Remote Sensing and GIS. This lecture explains how to process satellite data to produce coastal

geomorphology map which is one of the data used to assess the vulnerability of coast.

5. Dr. Mulia Purba (Department of Marine Science Technology, Bogor Agri. Univ.)

Title: Coastal Dynamic: Coastal Line Changes

This lecture explains coastal dynamic such as how the wind generates waves, wave propagation in the sea towards coast. How the wave and propagation resulted in erosion and accretion and causing shoreline change. The presentation also described the case study model of shoreline change in South Sulawesi, Indonesia.

6. Dr. I Wayan Nurjaya (Department of Marine Science Technology, Bogor Agri. Univ.)

Title: Ocean Waves, and Coastal Vulnerability

This lecture explains how the waves occurred at sea, the types of waves, wave energy, how to measure wave height, the process of coastal damage due to wave such as abrasion and accretion. The presentation also described the effect of coastal wave on costal vulnerability.

7. Dr. Jonson L. Gaol (Department of Marine Science Technology, Bogor Agri. Univ.)

Title: Assessment of Coastal Vulnerability using GIS

This lecture explained the analysis of a coastal vulnerability index (CVI) due to SLR, the parameters that influence on coastal vulnerability, and mapping of CVI using GIS.

8. Prof. Dr. Seichi Saitoh (Center for Sustainability of Science, Hokkaido University)

Title: An Operational use of Remote Sensing and Marine-GIS for Assessing the Climate Change Impact on Fisheries and Aqua Culture.

This lectures explained challenge for future fisheries management; case study application of remote sensing and marine-GIS for assessing the effect of global warming on Japanese Aquaculture Scallop and case study using VMS and satellite information for skipjack tuna fisheries management.

9. Dr. Henry Manik (Department of Marine science Technology, Bogor Agri. Univ.)

Title: Matlab for Oceanography Data Analysis and Image Processing This lecture explained the basic of Matlab software and application for data processing.

10. Dr. Robert R. Leben. (Colorado Center for Astrodynamics Research Center, Colorado University, USA)

Dr. Robert Leben has given some topics of lecture as follows: (a) Brief History of Satellite Altimetry, (b) Altimeter Range Corrections, (c) Mesoscale Eddies and the Gulf of Mexico, (d) Kelvin and Rossby Waves, (e) Sea Level Reconstruction using Tide Gauges and Satellite Altimetry, (e) Large Scale Coupled Ocean Atmosphere Oscillations

B. Laboratory Work

(1) In situ Sea Level Data Collection Processing and Analysis

Indonesia is an archipelagic country consisting of nearly 17,000 islands with a total coast line length exceeding of 81,000 km. However, the distribution of the existing National Sea Level Monitoring Network consisted only 60 stations which is considered less adequate to present data for all over Indonesia. National Coordinating Agency for Surveys and Mapping (NCASM) is the institution responsible for monitoring sea level in Indonesia. Dr. Parluhutan Manurung is a director of Indonesian Tide Monitoring from NCASM has given a lecture about sea level monitoring system in Indonesia and laboratory work on how to process sea level data from tide gauge (Figure 1).

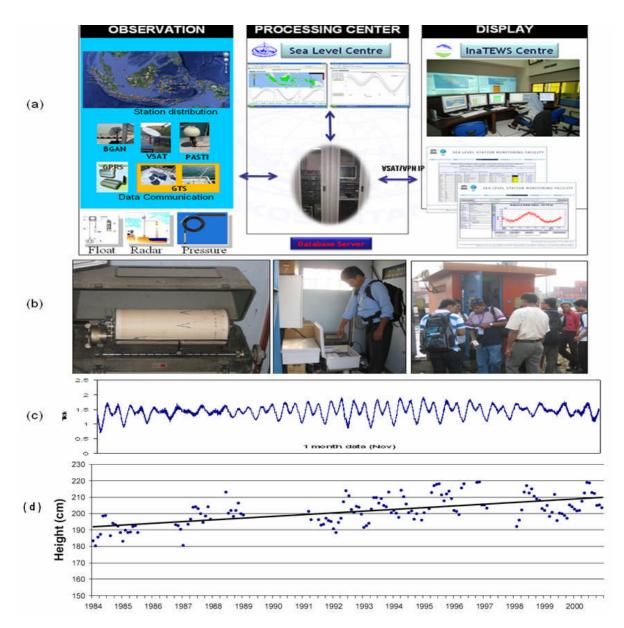


Figure 1. (a) Sea Level data collecting, processing, and analyzing system in Indonesia (b) Training participant in Jakarta field Tide Gauge (c) Example of sea Level data recording (d) SLR trend in Jakarta Coastal from insitu measurement (tide gauge).

(2) Satellite Sea Level Data Collection, Processing, and Analysis

Sea level data from satellite is very important for Indonesia because of the limited tidal stations in Indonesia. Dr. Robert from CCAR, Colorado University, has given lectures and lab work on data acquisition and processing of satellite altimeter sea level. Dr. Leben also provides material for the reconstruction of sea level using in situ and satellite data (Figure 2). All material processing and analysis of satellite altimeter data have been prepared in training modules.

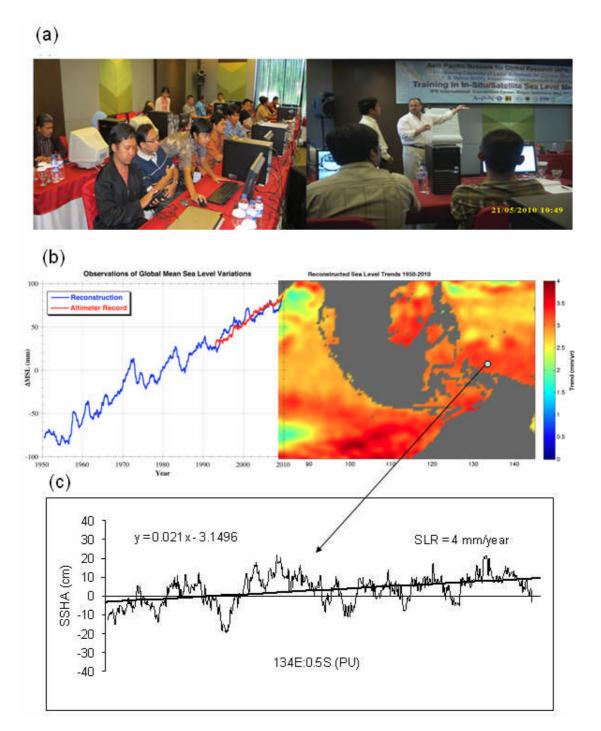


Figure 2. (a) APN training participant are processing satellite sea level data and Dr. Robert Leben was teaching sea level data processing (b) Reconstruction global and Indonesian mean sea level (c) Example of sea level rise trend from satellite in north of Papua, Indonesia.

(3) Coastal Inundation analysis

Coastal inundation analysis was used to map the coastal inundation area due to SLR 20-50 years later. Figure 3 is an example case study of mapping the coastal inundation in Indramayu District prepared by one of training participant after the training. The Results of inundation analysis for 20 years and 50 years later show that all Indramayu coasts will be suffer by SLR impact. However, coast area of some subdistricts, i.e. Sukra, Losarang, Cantigi, Sindang and Indramayu are dominant to be inundated. The coastal area impact of inundation prediction on 20 years later will reach 331.9393 ha⁻ and inundation will increase on 50 year later by 446,9281 ha. Therefore, it will be decreasing of width of land. For the case of Indramayu coast, decrease width of land will also be aggravated by coastal erosion. Land erosion process and inundation by SLR will easily happen on Indramayu coast, because the coast geomorphology is sandy land that can easily eroded and will be fast inundated (Figure 4).

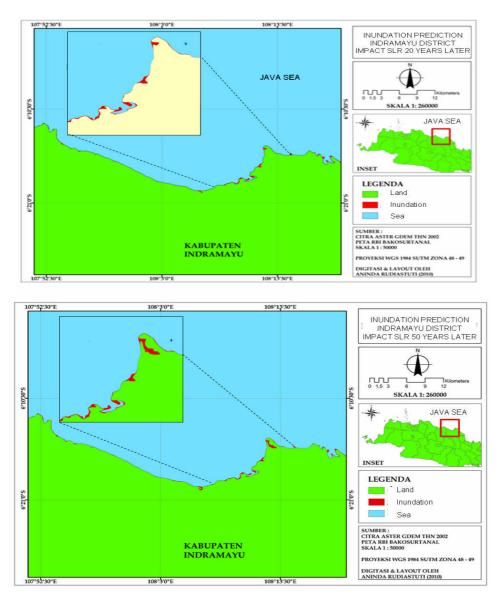


Figure 3. Inundation prediction impact SLR on 20 and 50 years later impact of SLR in Indramayu District.

Figure 4 depicted photographs of survey results on the field showing the condition of Indramayu coasts had land erosion and will be aggravated by the increase of SLR. A number of low land on coast (which is used as fish pond or rice field) will easily inundated by sea level rise.



Figure 4. Coastal erosion and fish pond in Indramayu District impact SLR

(4) Coastal Vulnerability analysis using GIS.

A coastal vulnerability index (CVI) was used to map the relative vulnerability of the coast to future SLR. The CVI ranks the following in terms of their physical contribution to SLR related coastal change: geomorphology, regional coastal slope, rate of relative sea-level rise, historical shoreline change rates, mean tidal range and mean significant wave height (Gornizt *et al.*, 1994). Processing and analyzing data for coastal inundation and vulnerability prepared in Module of Training.

(a) Geomorphology Map

In determining index of coastal vulnerability, the component of geomorphologic is one of variables that need to be assessed. Geomorphology is the study of landscape, including the nature and characteristics from

morphology, classification, difference and responsible process toward the formation of morphology.

Geomorphological process is a natural process that took place on the earth surface so that there is a change of land forms on the surface of earth. Changes in the form of land formations caused differences in the earth's surface that will form various compositions and physical characteristics and visually different. These differences can be clearly identified through the characteristic of relief/morphology, structure/lithology, and processes, geomorphology. Based on morphology, the coastal areas can be grouped into 4 types, namely: (1) Steep rugged coast (cliff), (2) Coastal coral reefs, (3) Beach, (4) Coastal brackish swampy. Parameter data are then classified according to the class of indicators proposed by Gornitz (1991). Groups of land cover types are: (1) Aluvial, including Pond, Salting, Rice Irrigation, Rain fed Low, moor/Field, (2) Briny Swamp, including: shrubs / bushes and swamps, (3) Mongrove forest, including Swamp Forest, (4) Beach building, including: building of Settlement, (5) Estuary and lagoon covers fresh water and coast land, (6) Beach Sand, includes sand beach and sand land. One example of geomorphological map is used for coastal vulnerability analysis is shown in Figure 5.

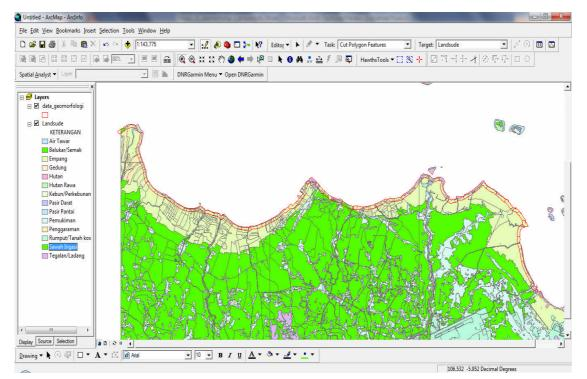


Figure 5. Geomorphology map for coastal vulnerability analysis

(b) Sea Level Rise Map

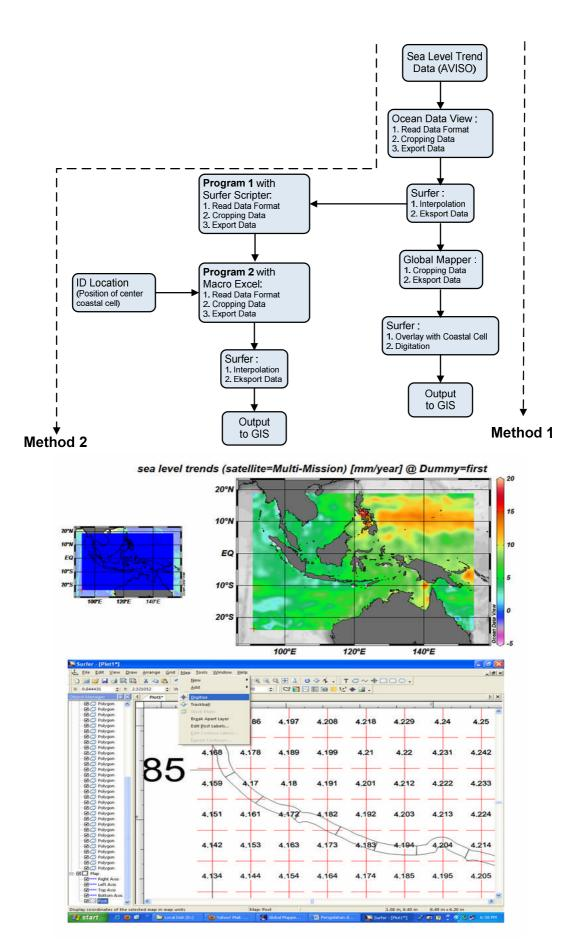
Sea-level rise is one of the parameters used in determining the vulnerability of coastal areas. This phenomenon will cause flood on some coastal areas even capable to submerge small island with a low slope in the time period which is generally relatively long. The higher SLR in a region and sloping topography, it can be said the region is vulnerable. Determination of this process would

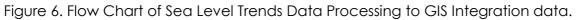
require the observation of sea surface height information for a relatively long, so sometimes difficult to obtain accurate information for a variety of vast coastal areas such as Indonesia. Determination in situ sea level rise is done by measuring the water level with the tide gauge, since the development of satellite technology then this process can be observed by using satellite altimetry. Observation of sea level with tide gauge and satellite altimetry can certainly complement each other information about SLR, where these data can be combined (merged) and the reanalysis process can be done.

Data trend of sea level changes can be obtained by satellite altimeters such as TOPEX/POSEIDON and JASON 1 and 2 which can be downloaded at the site: http://www.aviso.oceanobs.com/en/news/ocean-indicators/mean-sea-level/index.html. The resulting data format NetCDF (Network Common Data Form) using a grid system size 0,25°x 0,25° or approximately 27,8 km x 27,8 km and is available from October 1992 to July 2009 with worldwide coverage. Calculation of global sea level rise uncertainty analysis of each correction altimetry and comparison with tide gauge trends that give an error of about 0,6 mm/year at 90% confidence interval.

The objective of this laboratory work is that each participant is able to do the acquisition, processing and integrating data trend of relative sea level rise to the determination of Coastal Vulnerability Index (CVI).

Data processing changes in sea level trends (Sea Level Trend) can be done using two methods. Method 1 is the process of manual that is quite effective for data that is not too large. Method 2 is much more effective for large data because the process is assisted with programming. The use of these methods is also determined by the ability of participants in particular for understanding of the basics of BASIC programming language. The second method starts by extracting data netcdf format (*.nc) by using the ODV (Ocean Data View) into data formatted text (*. txt) in a wider area than the desired limit. This was done so that the interpolation results is for better. For the purposes of more detailed information as input in a cell at the beach it is necessary to interpolate to the size of spatial grid can be adjusted to the desired cell size by using Surfer (eg 1 km x 1 km). The result is truncated interpolation (cropping) as the desired area and exported into XYZ format data using Global Mapper. The last to enter the cell closest to the shoreline, then it is overlaid with coastline cells and digitized by using Surfer. Method 2 performed after interpolation with Surfer and then Program 1 is used to determine croping area after interpolated. Results from Program 1 as input to Program 2 which run with Macro MS. Excel where the output of the nearest value in the coastal cell. The overall result of this process is made in a table that will serve as input in the process of data integration in GIS. The data processing stages can be viewed in flow chart in Figure 6.





(c) Tide Map

Tide parameters were used to determining of coastal vulnerability index, which information about vertical difference between high tide and low tide it is called the tidal range that contribute to coastal inundation hazard. Information about the tides can be obtained through measurements on the field or using the tidal prediction. Along with the improvement of science and technology, so information about the tide can be obtained via ernet in the form of real-time data or model result. Based on the periodic characteristic of sea surface level because of tides can be predicted/modeled more accurately in the long time range, so the highest range of tidal can be known.

More information about sea surface level can be accessed from http://uhslc.soest.hawaii.edu/ uhslc/data.html which produced by Joint Archive for Sea Level (JASL), the official of JASL now is Global Sea Level Observing System (GLOSS) data center. In Indonesia, National Coordinating Agency for Surveys and Mapping (BAKOSURTANAL) became contributor of this The other information about sea level can be accessed from data. http://www.ioc-sealevelmonitoring.org/list.php which is global monitoring station services for measurement of real time sea surface. These service are part of the IOC programme consisted of (i) the Global Sea Level Observing System Core Network, and (ii) the networks under the regional tsunami warning systems in the Indian Ocean (IOTWS), North East Atlantic & Mediterranean (NEAMTWS), Pacific (PTWS) and the Caribbean (CARIBE-EWS). In Indonesia the contributor of data is BAKOSURTANAL where there are 19 stations scattered in the Indonesian seas.

In this laboratory work, tidal information obtained through the prediction with the tide prediction model global NAOTIDE which is assimilation from TOPEX/POSEIDON data and global and regional model around of Japan. This model was developed by Matsumoto, K., T. Takanezawa, and M. Ooe and run with the FORTRAN software.

Tide prediction begins with searching the central point coordinate of the cell that we created earlier. The central point will be input in the tidal prediction using NAOTIDE. Sample of tidal data listed in Table 1. After getting the central point of the cell, NAOTIDE will be running on FORTRAN software. In this program it is only needed to change coordinates of place to have tide prediction (center point of cell), time prediction, and output file name from this program. After running, the result of this program will be printed on the file that had been defined earlier. The result of prediction is hourly sea level, and then to obtain the tidal range we calculate the difference between the highest water level (high water) and lowest (low water). The overall result of this process is made in a table that will serve as input in the data integration in GIS process. The steps of general processing data and sample of the data can be seen in Figure 7.

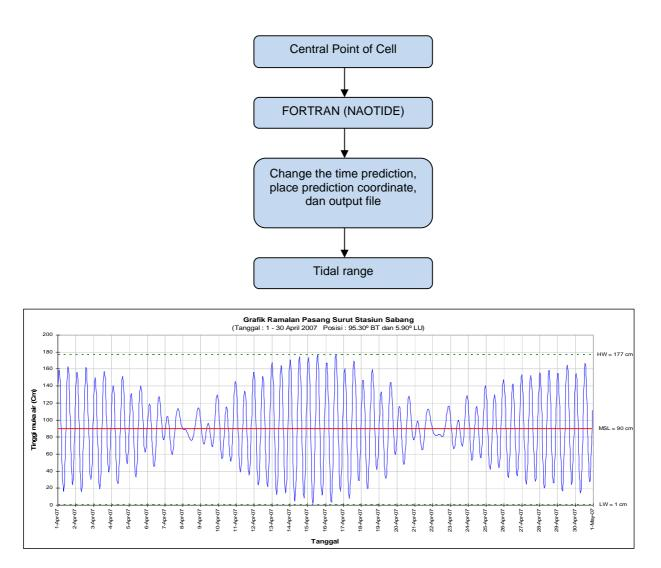


Figure 7. Flowchart tide prediction data and sample of visualization tidal prediction in Sabang Station.

Geocentric	tidal	height										
Elapsed	day	Tide(cm)	Short-p	Long-p	М	D	Yr	н	м	MJD	Longitude	Latitude
	0	<mark>21.802</mark>	24.51	-2.708	12/	1	2008	0:00	0	54801	106.398	-6.0077
	0.041667	<mark>32.262</mark>	34.959	-2.697	12/	1	2008	1:00	0	54801.04	106.398	-6.0077
	0.083333	<mark>39.455</mark>	42.141	-2.686	12/	1	2008	2:00	0	54801.08	106.398	-6.0077
	0.125	<mark>42.662</mark>	45.336	-2.674	12/	1	2008	3:00	0	54801.13	106.398	-6.0077
	0.166667	<mark>41.748</mark>	44.41	-2.662	12/	1	2008	4:00	0	54801.17	106.398	-6.0077
	0.208333	<mark>37.153</mark>	39.803	-2.649	12/	1	2008	5:00	0	54801.21	106.398	-6.0077
	0.25	<mark>29.753</mark>	32.39	-2.637	12/	1	2008	6:00	0	54801.25	106.398	-6.0077
	0.291667	20.651	23.275	-2.623	12/	1	2008	7:00	0	54801.29	106.398	-6.0077
	0.333333	<mark>10.943</mark>	13.552	-2.61	12/	1	2008	8:00	0	54801.33	106.398	-6.0077
	0.375	<mark>1.515</mark>	4.111	-2.595	12/	1	2008	9:00	0	54801.38	106.398	-6.0077
	0.416667	<mark>-7.071</mark>	-4.49	-2.581	12/	1	2008	10:00	0	54801.42	106.398	-6.0077
	0.458333	<mark>-14.597</mark>	-12.031	-2.566	12/	1	2008	11:00	0	54801.46	106.398	-6.0077

Table 1. Sample output tidal prediction with NAOTIDE program

(d) Significant wave height Processing

Significant wave height is wave height average (from peak to valley) from onethird highest sea wave. In coastal vulnerability, the significant wave height becomes a parameter related to the coastal inundation hazard. Utilization of this wave data is hardly done due to the lack of data on a national scale waves in Indonesia. There are rarely observed wave data in situ, so it requires data derived from satellite altimetry.

Significant wave height data derived from ECMWF (European Centre for Medium-Range Weather Forecasts) can be downloaded from <u>http://ecmwf.int/</u>. Processing method is a reanalysis of the data used, and the assimilation model (numerical weather prediction) satellite and in situ data. This organization provides a medium-long term forecasting for the data's atmosphere / weather, and super-computing facilities for scientific research and the scientific and technical cooperation with the satellite agency and the European Commission. ECMWF is also a result of the development of dynamic and synoptic meteorology more than 100 years and more than 50 years of development in numerical weather prediction (Numerical Weather Prediction). In 1998 the seasonal forecasting system started operation and in 2002 introduced a monthly forecasting system. The data processing step can be seen in Figure 8 and the example result of SWH data processing results shown in Figure 9.

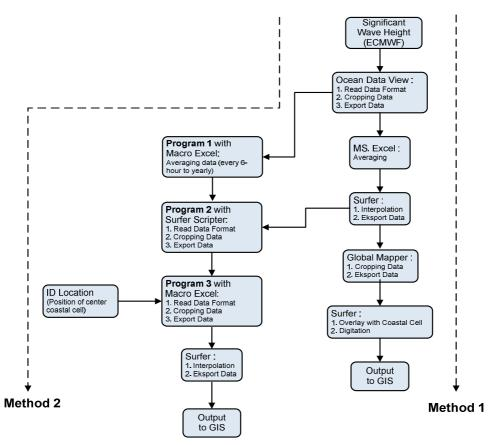


Figure 8. Process Flow Chart of Significant Wave Height Data Acquisition Value to Nearest with cells Coastal.

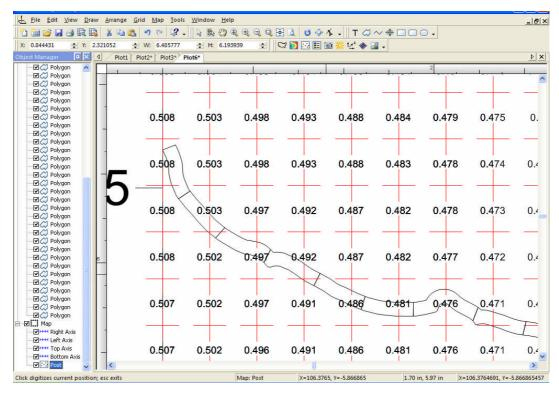
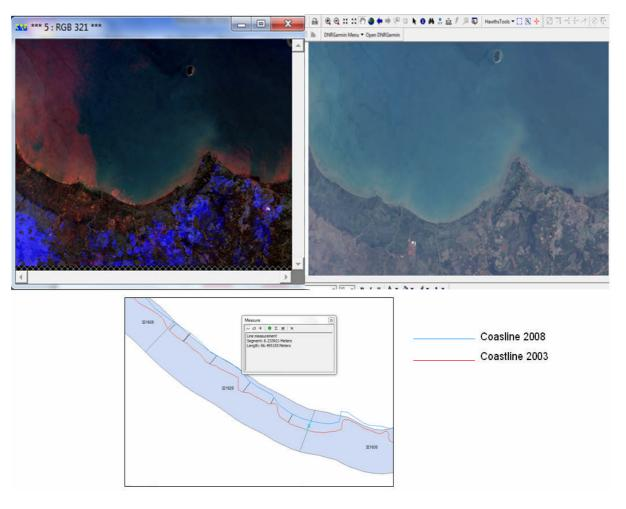


Figure 9. Example Significant Wave Height Data Processing

(e) Coastline Change Map

Changes in shoreline is one of the parameters used in the determination of Coastal Vulnerability Index. The beach is a zone that is dynamic because it is a zone of intersection and interaction between air, land and sea. The coastal zone continues to experience ongoing adjustment process leading to a natural balance to the impact of external and internal influences both natural and human intervention. Natural factors such as waves, currents, tides, wind action, climate, and tectonic and volcanic activity. While the activity of human intervention is the use of coastal areas such as industry, fisheries, ports, mining and settlement. Then the coastal shoreline change of the coastal region was declared vulnerable.

Shoreline change can be divided into positive and negative changes. Positive change is if the process of sedimentation occurred in the coastal region. While the negative change is in case of abrasion on coastal processes, so that the coastline will retreat toward the mainland. Shoreline change can be determined through satellite imagery or a mathematical model based on the proportion of coastal sediments. In this activity, data used to identify variables shoreline change obtained from the SPOT image in 2003 as information and 2008 shoreline early as the end of the shoreline information (Figure 10).





(f) Coastal Elevation Map

There are many way to obtain Digital Elevation Model (DEM) data, Interferometric Synthetic Aperture Radar (SAR) is new algorithm to create a new DEM data. Image data from SAR images can be obtained from satellite or plane rides, such SRTM and ASTER data. In this training we used Global Digital Elevation Model (GDEM) derived from satellite Advanced Spaceborne Thermal Emission and Reflection Radiometer(ASTER). GDEM has the accuracy (spatial resolution) 30 meters, while the coverage area is nearly the entire surface of the earth. GDEM data can be downloaded on http://www.gdem.aster.ersdac.or.jp, which released the data format is TIF (Tag Image Format) which can be opened directly in GIS software, making it easier for further analysis.

In the DEM data processing there are software that is used, namely the Global Mapper and ArcGIS 9.2 is substituted, equipped with Hawths Analysis Tools. In general there are several steps in the processing of DEM data, such as reading data, cropping data, extraction of data, reading data into ArcGIS, the search slope, Grid statistical each cell, the integration of data into GIS. The Sample of elevation map derived from SRTM data shown in Figure 11.

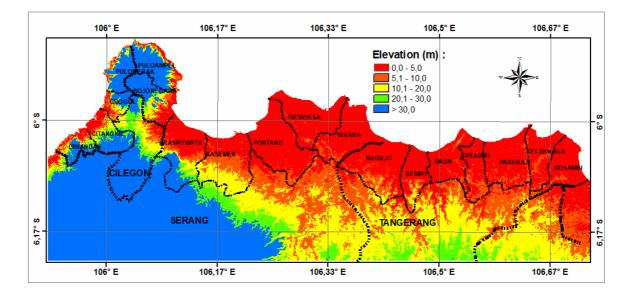


Figure 11. Elevation map derived from SRTM data

(f) Data Integration and determining of Coastal Vulnerability Index

The value of coastal vulnerability index influenced by six parameter, that is geomorphology, relative sea level rise, mean tidal range, mean wave height, coastal slope, and shoreline change. These parameters have constant and dynamic value changed to time. The parameters which have changed value are geomorphology, relative sea level, and coastal slope. While the parameters that have a dynamic values are mean tidal range, mean wave height, and shoreline changed.

Before obtaining the value of coastal vulnerability index, the six parameter values must be classified into five classes, namely is very low, low, medium, high, and very high. These processes have four cases that will affect the range of classes from the six parameters. The cases are west coast, east coast, national and local, but here only local case will be discussed only in local cases. The criteria of coastal vulnerability index shown in Tabel 2. Value of coastal vulnerability index can be calculated by the formula (Thieler and Hammar-Klose, 2000):

$$CVI = \sqrt{\left(\frac{a \times b \times c \times d \times e \times f}{6}\right)}$$

Where

- a= geomorphology parameter
- b= relative sea level rise parameter
- c = mean tidal range parameter
- d= mean wave height parameter
- e = slope parameter
- f = shoreline changed parameter

		Ranking				
Parameters	Units	Very Low	Low	Medium	High	Very High
		1	2	3	4	5
Geomorphology	-	Rocky, cliffed coastal, fjords,	Medium cliffs, indented coasts	Low cliffs, glacial drift, alluvial plain	Cobble beaches, estuary, lagoon	Barrier beaches, sand beaches, salt marsh, mud flats, deltas, mangrove, coral reefs
Coastal Slope	%	>1,9	1,3 – 1,9	0,9 – 1,3	0,6 - 0,9	<0,6
Relative sea level rise	mm/	<-1,21	-1,21 – 0,1	0,1 – 1,24	1,24 – 1,36	>1,36
Relative sea level lise	year					
Shoreline erosion/accretion	m/	>+2,0	+1,0 - +2,0	-1,0 - +1,0	-1,12,0	<-2,0
	year	Accretion	Accretion	-1,0 - +1,0	Erosion	Erosion
Mean tidal range	m	>6,0	4,1 - 6,0	2,0-4,0	1,0 - 1,9	<1,0
Significant wave height	m	<1,1	1,1 – 2,0	2,0 - 2,25	2,25 – 2,60	>2,60

Table 2. Coastal Vulnerability Index (Thieler and Hammar-Klose, 2000; USGS).

After we get the CVI values, then these values will be integrated into each cell spacially. Integration of this values will use *ArcGis* software. Examples of coastal vulnerability analysis on SLR impact using the GIS shown in Figure 12.

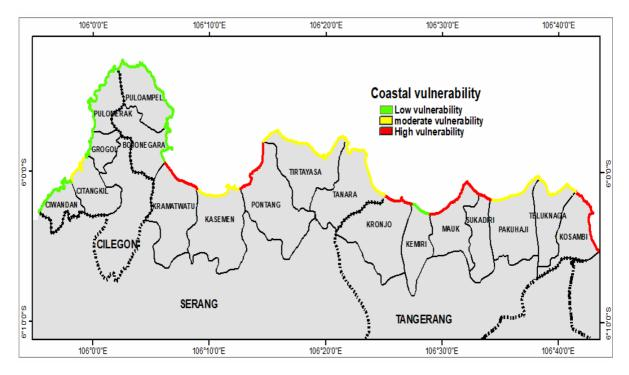
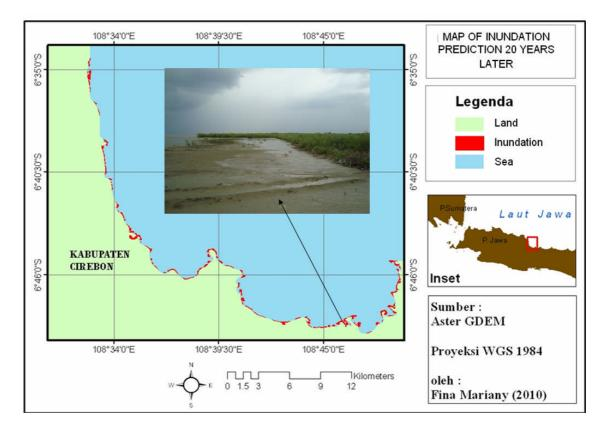


Fig 12. Map of Coastal Vulnerability in Baten Area, Java

After conducting field studies in each region, the training participants found the problem i.e. the lack of local spatial data such as tidal data, geomorphology, and significant wave height data. This data is very important to analyze the vulnerability of the coast. Therefore it is expected that government agencies should plan the program activities for the procurement of spatial data.

3.2 Field Study in each local area of participant

After completion of training, all participants conducted field studies in each region. Participants analyzed the trend of SLR data from satellite altimeter and use the SLR data to assess the inundation along the coast due to SLR. They also conduct field checks by taking photos of beach conditions. Some examples of field study results of the workshop participants are presented in Figure 13. The full report of field study by participants are presented in proceedings.



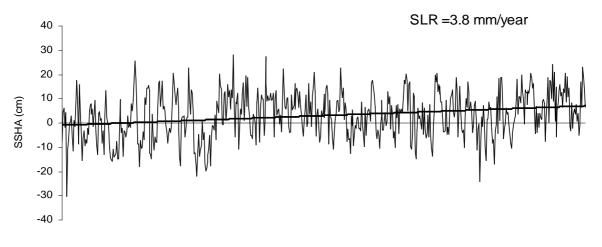


Figure 11. Coastal condition and Indundation prediction 20 year later and SLR trends

3.3 Workshop

After training participants conduct field studies, they were invited back to attend the workshop. At the workshop discussed the results of the study in the field. In general, the participants have difficulties to obtain a local spatial data which used for coastal vulnerability analysis.

At the workshop invited speakers from several related institutions, such as the Ministry of Maritime Affairs and Fisheries, Bureau of Meteorology, Climatology and Geophysics, Indonesian Institute of Oceanography, National Coordinating Agency for Surveys and Mapping, National Development Planning Agency. Workshop activities conducted at Delamer Hotel during 3 days from 10 to 12 December 2010 (Figure 12).



Figure 14. Workshop activities at Delamer Hotel, Puncak Bogor, Indonesia

Here we give a short characterization of the contents of the presentations.

 Dr. Subandono Diposaptono (Director of Coastal and Marine, Ministry of Marine Affairs and Fisheries, Indonesia)
 Title : Impacts and Adaptation of Sea Level Rise In coastal and small islands This presentation explained the vulnerability and impacts SLR on coastal areas and small islands, the process of adaptation to climate change, Case Study of Central Java and in particular the Semarang City and Pekalongan Regency.

This study also generates spatial information inundation depth at each position in the SLR 100 such scenarios. Spatial depth of inundation depth information is presented in the form of a pool of depth contour lines.

Inundation depth data integration and IKONOS satellite images of 2007 are presented in the figure below. The Figure 15 shows the shape and depth of inundation of land use which will be experienced in scenario SLR 100 years.

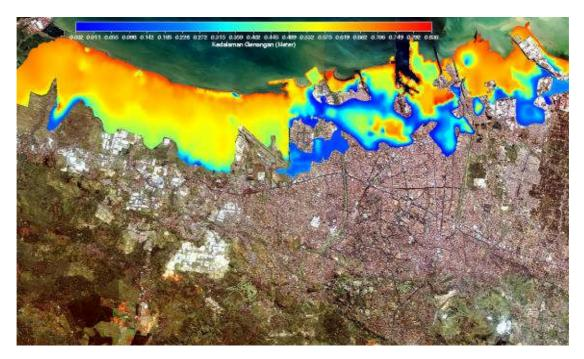


Figure 15. Spatial data on the depth of inundation SLR 100 years (0.775 m) future. Color difference above a portrait of inundation depth difference in meters in the coastal city of Semarang.

- (2) Dr. Parluhutan Manurung (Director of Tidal and Gravity, National Coordinating Agency for Surveys and Mapping) Title: Sea Level Rise Monitoring in Indonesia This presentation explained the monitoring system sea level in Indonesia, tide data processing, tides prediction, analysis sea level trend in some location in Indonesia.
- (3) Dr. Augy Syahailatua (Director of Ambon Station Indonesian Institute of Oceanography)
 Title : Climate Change Impact on Marine Resources and Fisheries
 This presentation explained the impact of SLR on marine ecosystem, costal fishery, fish distribution, spawning ground and fish sustainability.
- (4) Dr. Nurhayati (Director of Marine Climate, Bureau of Meteorology, Climatology and Geophysics).
 Title : Data availability for analysis of climate change and impact on marine

litle : Data availability for analysis of climate change and impact on marine and fisheries.

This presentation explained the responsibility of Indonesian local government to support spatial data.

 (5) Raja Siregar (Resilience & Adaptation Team Leader of ICCTF Project, National Development Planning Agency).
 Title: Climate Change: Indonesian Adaptation and Mitigation Activities Priority.
 This presentation explained the Indonesia Climate Change Sectoral

This presentation explained the Indonesia Climate Change Sectoral Roadmap (ICCSR). Priorities mitigation and adaptation activities in Marine

Sector such as (1) Marine, Coastal and Small Island Ecosystem Mitigation and Adaptation, (2) Integrated Vulnerability and Adaptation Assessment to Sea Level Rise of Coastal Areas, (3) The high spatial and accuracy of Digital elevation Model and land cover data development for the rapid sea level rise assessment on the coastal region, (4) The Role and Dynamics of Coastal Ecosystem in Oceanic CO2 Cycles, (5) The Influence of Climate Change on Coastal Protection Planning and Policies in Indonesia, (6) Marine, Coastal and Small Island Ecosystem Mitigation and Adaptation, (7) Indonesian Coral Triangle Initiatives Program, (8) Integrated Vulnerability and Adaptation Assessment to Sea Level Rise of Coastal Areas.

4. Conclusions

After finishing the activity of training, field studies and workshops, we have enhanced the ability of trainees to assess the vulnerability of coastal areas of the SLR. We also evaluate that this activity has been growing the concern of scientists and policy makers on the negative impacts SLR. Through this workshop, the policy makers and training participants are expected to plan mitigation and adaptation activities to anticipate SLR.

5. Future Directions

These training activities are planned to be held every year given the vast beaches in Indonesia and the still limited ability and number of Indonesian scientists and institutions in assessing coastal vulnerability to SLR.

Data from satellite sea level is very important for Indonesia because tide gauge equipment is still limited in number. Therefore, research to improve the accuracy of the measurement of sea level becomes very important to do in the future.

Generally coastal areas in Indonesia experienced a negative impact on the SLR, the mitigation and adaptation activities must be done for example by replanting mangroves in the damaged region.

References

- BAPPENAS. 2010. Indonesian Climate Change Sectoral (ICCSR) Road Map. National Development Planning Agency ICCSR (www.bappenas.go.id)
- Gornitz, V.M., Daniels, R.C., White, T.W., and Birdwell, K.R., 1994, The development of a coastal vulnerability assessment database, vulnerability to sea-level rise in the U.S. southeast: Journal of Coastal Research, Special Issue No. 12, p. 327-338.
- Manurung, P. 2004. Permanen Sea Level Monitoring in Indonesia. GLOSS Training . February, 2004 Malaysia.
- Saidy, A.R., and Y. Aziz. 2009. Sea level Rise in South Kalimantan, Indonesia An Economic Analysis of Adaptation Strategies in Agriculture . Research Report. Faculty of Agriculture, Lambung Mangkurat University, Banjar Baru. Indonesia Co-published by the International Development Research Center.
- Thieler, E.R., and E.S. Hammar-Klose. 2000. National Assessment of Coastal Vulnerability to Sea-Level Rise: Preliminary Results for the U.S. Gulf of Mexico Coast. U.S. Geological Survey Open-File Report 00-179. Woods Hole, Massachusetts.

Appendices:

Appendix 1. Training and Workshop (Agenda)

INCREASING CAPACITY OF LOCAL SCIENTISTS FOR CLIMATE CHANGE IMPACT & VULNERABILITY ASSESSMENT ON INDONESIA ARCHIPELAGOS:

TRAINING IN IN-SITU/SATELLITE SEA LEVEL MEASUREMENT

IPB International Convention Centre (IICC), Bogor (17-24 May 2010)

17 May : Opening Ceremony

- 08.00 08.30 Registration
- 08.30 09.00 Opening Ceremony (Speech : Training Coordinator, Head of Marine Science and Technology Department)
- 09.00 10.00 Global Warming (Dr. Alan Koropitan, ITK-IPB)
- 10.00 10.30 Coffee Breaks
- 10.30 12.00 Tidal (Dr. Parluhutan Manurung)
- 12.00 13.00 Break (Lunch, etc)
- 13.00 15.00 Sea Level Rise (Dr. Parluhutan Manurung)
- 15.00 15.15 Coffee Breaks
- 15.15 17.00 Vulnerability Assessment to SLR (Dr. Ivonne Rajawane)

18 May : Lecture and Laboratory Work

- 08.00 09.00 Wave (Dr. I Wayan Nurjaya, ITK, IPB)
- 09.00 10.00 Coastal Geomorphology/Landuse (Dr. Bisman Nababan)
- 10.00 10.15 Coffee Breaks
- 10.15 12.00 Laboratory Work : GIS for assessment of coastal vulnerability (Samsul Bahri)
- 12.00 13.00 Break (Lunch, etc)
- 13.00 14.00 Laboratory Work : GIS for assessment of coastal vulnerability (Anggi Afif)
- 14.00 15.00 Coastal Line (Erosion/Accretion) (Prof. Dr. Mulia Purba)
- 15.00 15.15 Coffee Breaks
- 15.15 17.00 Laboratory Work : Introduction to Remote Sensing (Risti Endrian)

19 May : Laboratory Work

- 08.00 10.00 Laboratory Work : Geomorphology data processing (Sakka)
- 10.00 10.15 Coffee Breaks
- 10.15 12.00 Laboratory Work : Sea level trend data processing (M. Tri Hartanto)
- 12.00 13.00 Break (Lunch, etc)
- 13.00 15.00 Laboratory Work : Tidal data processing (Asyari Adisaputra)
- 15.00 15.15 Coffee Breaks
- 15.15 17.00 Laboratory Work : Significant wave height data processing (Erwin Maulana)

20 May : Laboratory Work

- 08.00 10.00 Laboratory Work : Elevation and slope data prosessing (Santoso)
- 10.00 10.15 Coffee Breaks
- 10.15 12.00 Laboratory Work : Coastal shore line change data processing (Samsul Bahri)

- 12.00 13.00 Break (Lunch, etc)
- 13.00 15.00 Laboratory Work : Determining the Coastal Vulnerability Index (Tim)
- 15.00 15.15 Coffee Breaks
- 15.15 16.00 Laboratory Work : Case study (Andri Purwandani)
- 16.00 17.00 Matlab Introduction (Dr. Henry Munandar)

21 May – Introduction to Satellite Altimetry (Lecture & Lab Work)

- 08.00 08.45 Lecture Survey of Satellite Altimetry (Dr. Robert Leben)
- 09.00 12.00 Laboratory Work
- 12.00 13.00 Break (Lunch, etc)
- 13.00 14.00 Afternoon Lecture Datasets and Data Access
- 14.00 17.00 Laboratory Work

22 May - Ocean Circulation - Mesoscale and Large Scale (Lecture & Lab Work)

- 08.00 08.45 An operational use of remote sensing and marine-GIS for assessing the climate change impact on fisheries and aquaculture (Prof. Seichi
- 09.00 10.00 Saitoh)
- 10.00 12.00 Lecture Mesoscale/Geostrophic (Dr. Robert Leben)
- 12.00 13.00 Laboratory Work
- 13.00 14.00 Break (Lunch, etc)
- 14.00 17.00 Lecture Large Scale/Climate (Dr. Robert Leben) Laboratory Work

23 May – Field Study

12.00 – 15.00 Tanjung Priok Port, Jakarta: (In situ Sea Level Measurement)

24 May – Indonesian Sea Level (Lecture & Laboratory Work)

- 08.00 08.45 Lecture (Dr. Robert Leben)
- 09.00 12.00 Laboratory Work (Dr. Robert Leben)
- 12.00 13.00 Break (Lunch, etc)
- 13.00 14.00 Lecture (Dr. Robert Leben)
- 14.00 17.00 Laboratory Work (Dr. Robert Leben)
- 17.00 17.15 Closing

Appendix 2.

Increasing Capacity of Local Scientists for Climate Change Impact & Vulnerability Assessment on Indonesia Archipelagos:

Workshop In In-Situ/Satellite Sea Level Measurement

Delamer Hotel, Puncak Bogor, 10-11 November, 2010

10 November 2010:

 18.00-19.00
 Registration

 19.00-19.30
 Opening

 19.30-10.45
 General Discussion

 19.45-21.00
 Dinner

11 November 2010:

- 08.30-10.00 Review of participant experience in field station
- 10.00-10.30 Coffie Break
- 10.30-12.00 Problem Solving (Inundation and vulnerability coast analysis)
- 12.00-13.30 Break: Lunch etc.
- 13.00-15.00 Presentation of Participants
- 15.00-15.30 Coffie break
- 15.30-17.00 Presentation of Participants

12 November 2010 (Invited Speaker Presentation)

- 08.00-08.30 ; Sea Level Monitoring in Indonesia (Dr. Parluhutan Manurung, Director of Tidal and Gravity, National Coordinating Agency for Surveys and Mapping).
- 08.30-09.00 : Climate Change Impact on Marine Resources and Fisheries (Dr. Augy Syahailatua (Director of Ambon Station Indonesian Institute of Oceanography).
- 09.00-09.30: Data availability for analysis of climate change and their impact on marine and fisheries. (Dr. Nurhayati (Director of Marine Climate, Bureau of Meteorology, Climatology and Geophysics).
- 09.30-10.00 : Impacts and Adaptation of Sea Level Rise In coastal and small islands. (Dr. Subandono Diposaptono (Director of Coastal and Marine, Ministry of Marine Affairs and Fisheries, Indonesia).
- 10.30-11.00: Climate Change: Indonesian Adaptation and Mitigation Activities Priority. Raja Siregar (Resilience & Adaptation Team Leader of ICCTF Project, National Development Planning Agency).

11.00-12.00: Discussion 12.00-13.00: Lunch, etc. 13.00-15.00: Discussion Closing Remark

Appendix 3. List of Participants

Speakers/Lecture:

No.	Name	InstitutionAddress
		Department of Marine Science & Technology,
	Dr. Alan Koropitan	Bogor Agricultural University.
1.		Marine Center Campus, FPIK-IPB Darmaga, Bogor
		16680, Indonesia. Tel/Fax: +62-251-8623644
		Email: alanfrendy@yahoo.com
		National Coordinating Agency for Surveys and
	Dr. Barlubutan	Mapping.
2.	Dr. Parluhutan	JI. Raya Jakarta-Bogor KM 46m Cibinong, Indonesia.
	Manurung	Tel/Fax: +62-21-8753155/+62=21-87908988/87916647
		Email: <u>parluhutan@bakosurtanal.go.id</u>
		Study Program of Oceanography, Bandung Institute
		of Technology.
3.	Dr. Ivonne Rajawane	JI. Ganesa, Bandung
		Tel/Fax: +62-22-2505253 etx:3182
		E-mail: <u>ivonnemr@geoph.itb.ac.id</u>
		Department of Marine Science & Technology,
		Bogor Agricultural University.
4.	Dr. I Wayan Nurjaya	Marine Center Campus, FPIK-IPB Darmaga, Bogor
		16680, Indonesia. Tel/Fax: +62-251-8623644
		Email: nurjaya@ipb.ac.id
	Dr. Bisman Nababan	Department of Marine Science & Technology,
		Bogor Agricultural University.
5.		Marine Center Campus, FPIK-IPB Darmaga, Bogor
		16680, Indonesia. Tel/Fax: +62-251-8623644
		Email: simson_naban@yahoo.com
		Department of Marine Science & Technology,
		Bogor Agricultural University.
6.	Prof. Dr. Mulia Purba	Marine Center Campus, FPIK-IPB Darmaga, Bogor
		16680, Indonesia. Tel/Fax: +62-251-8623644
		Email: mpsiboro@yahoo.com
		Department of Marine Science & Technology,
	Dr. Henry Munandar	Bogor Agricultural University.
7.	Manik	Marine Center Campus, FPIK-IPB Darmaga, Bogor
		16680, Indonesia. Tel/Fax: +62-251-8623644
		Email: henrymanik@yahoo.com
		Colorado Center for Astrodynamics Research
		Center, Colorado University, Boulder. USA.
8.	Dr. Robert Leben	ECNT 320, 431 UCB, University of Colorado
		Boulder, CO 80309-0431
		PHONE: (303) 492-3105 FAX: (303) 492-2825
		Email: leben@colorado.edu
		Center for Sustainability of Science, Hokkaido
		University.
9.	Prof. Seichi Saitoh	3-1-1 Minato-cho, Hakodate 041-8611.
		Tel/Fax: Tel. +81-138-40-5501
		E-mail: ssaitoh@salmon.fish.hokudai.ac.jjp
10.	Dr. Jonson L. Gaol	Department of Marine Science & Technology,
· ••		Bogor Agricultural University.

		Marine Center Campus, FPIK-IPB Darmaga, Bogor 16680, Indonesia. Tel/Fax: +62-251-8623644 Email: jonsonrt@yahoo.com
11	Dr. Augy Syahailatua	Institute of Oceanology UPT- LIPI Ambon Tel/Fax: +628128832515 E-mail: augy_lipi@yahoo.com
12	Dr. Nurhayati	Marine Climate, Bureau of Meteorology, Climatology and Geophysics (BMKG) Jl. Angkasa I, No.2 Kemayoran, Jakarta Pusat 10720 Telp/Fax: +62 21 4246321/ +62 21 4246703. E-mail : <u>noer@bmg.go.id</u>
13	Dr. Subandono Diposaptono	Directorate of Marine and Coastal. Ministry of Marine Affairs and Fisheries, Jl. Merdeka Selatan, Jakarta, Indonesia Tel/Fax: e-mail:subandono.diposaptono@yahoo.com
14	Raja Siregar	Indonesia Climate Change Trust Fund (ICCTF) Wisma Bakrie 2, 6th Floor Jl. H.R. Rasuna Said Kav. B-2 Jakarta 12920 - Indonesia Phone: +62 (21) 57945760 Fax: +62 (21) 57945759 E-mail: <u>p_rajasiregar@yahoo.co.id</u>

Instructors:

No.	Name	Insitution/Address
1.	Samsul Bahri	Department of Marine Science & Technology, Bogor Agricultural University. Marine Center Campus, FPIK-IPB Darmaga, Bogor 16680, Indonesia. Tel/Fax: +62-251-8623644 <u>mycacul@gmail.com</u>
2.	Risti Endriani Arhatin	Department of Marine Science & Technology, Bogor Agricultural University. Marine Center Campus, FPIK-IPB Darmaga, Bogor 16680, Indonesia. Tel/Fax: +62-251-8623644 University: <u>ristyend@yahoo.com</u>
3.	Anggi Afif	Department of Marine Science & Technology, Bogor Agricultural University. Marine Center Campus, FPIK-IPB Darmaga, Bogor 16680, Indonesia. Tel/Fax: +62-251-8623644 afif_muzaki@yahoo.co.id
4.	Sakka	Hasanuddin University Makassar Indonesia. <u>sakka_psl@yahoo.com</u>
5.	M. Tri Hartanto	Department of Marine Science & Technology, Bogor Agricultural University. Marine Center Campus, FPIK-IPB Darmaga, Bogor 16680, Indonesia. Tel/Fax: +62-251-8623644 <u>tri_itk@yahoo.com</u>

6.	Asyari Adisaputra	Department of Marine Science & Technology, Bogor Agricultural University. Marine Center Campus, FPIK-IPB Darmaga, Bogor 16680, Indonesia. Tel/Fax: +62-251-8623644 duadua maret@yahoo.co.id
7.	Erwin Maulana	Department of Marine Science & Technology, Bogor Agricultural University. Marine Center Campus, FPIK-IPB Darmaga, Bogor 16680, Indonesia. Tel/Fax: +62-251-8623644 <u>erwin_maulana2002@yahoo.com</u>
8.	Santoso	Department of Marine Science & Technology, Bogor Agricultural University. Marine Center Campus, FPIK-IPB Darmaga, Bogor 16680, Indonesia. Tel/Fax: +62-251-8623644 <u>matihsantos@gmail.com</u>
9.	Heron Surbakti	Sriwijaya Unversity Kampus UNSRI Palembang heronsurbakti@yahoo.com
10.	Andri Purwandani	Agency for Assessment and application of technology JI. Thamri Jakarta, Indonesia

Participants:

No	Name	Institution/Address
1.	Achmad Fachruddin Sayh	Tronojoyo University Jl. Raya Telang PO.BOX 2 Kamal Bangkalan Madura, Indonesia Telp. 031 3011146 fahrudin unijoyo@yahoo.com
2.	Andi Rahman	Ministry of Marine Affair and Fisheries Biro Perencanaan Jl. Medan Merdeka No. 16 Lt. 7 Gedung Mina Bahari I Jakarta, Indonsia rahmandika99@yahoo.co.id
3.	Aris Ismanto	Diponegoro University Jl. Prof. H. Soedarto SH Rembalang Semarang - 50265 aris.ismanto@gmail.com aris.ismanto@undip.ac.id
4.	Edison Harteman	University of Palangkaraya Jl. Yos Sudarso Tanjung Nyaho Palangkaraya 73112 Telp. +6281310251559 <u>edisasan@yahoo.com</u>
5.	Eka Rosdiman	Regional Planning and Development (BAPPEDA)Kabupaten Subang Jl. Dewi Sartika No. 2 Subang <u>cakep_abiz_pisan@yahoo.com</u>
6.	Yehiel Hendry	The State Unversity of Papua

	Dasmasela	Jl. Gunung Salju Amban Manokwari, Papua Barat
		dasmasela.hendry@gmail.com
		Regional Planning and Development
		BAPPEDA Kab. Sukabumi
7	Abdul Naafi	Komp. Perkantoran Pemda Jajaway
7.		Pelabuhanratu Sukabumi
		No. Telp (0266) 434085
		naafisekpri@gmail.com
		University of Riau
_		Kampus Binawidya Km. 12,5 Kelurahan Simpang
8.	Mubarak	Baru Panam - Pekanbaru – Riau
		mubarakhalim@yahoo.com
		Ministry of Marine Affair and Fisheries
		KKP Prop. Papua Barat
9.	Justhinus Choendrat	JI. Merdeka 7B, Manokwari
7.	Peday	
		Telp 0986213182
		ikanprov_1169@yahoo.com
		Ministry of Marine Affair and Fisheries
		KKP Prop. Kalimantan Barat
10.	M. Alinurdin	Jl. Sutan Syahrir No. 16 Pontianak
		Telp. 0561 766073
		<u>ali_sidang@gmail.com</u>
	Adnan	Mulawarman University
11.		Jl. Gunung Tabur No.1 Kampus UNMUL Gn. Kelua
		Samarinda
		adnanafiqah28@gmail.com
		Ministry of Marine Affair and Fisheries
		DKP Prop. Bangka Belitung
12.	Kemal Taj	Komp. Perkantoran Kep. Babel
		JI. Pulau Bangka, Kel. Air Itam
		kemaltaj_9387@yahoo.co.id
		Fakultas Perikanan dan Ilmu Kelautan Universitas
		Haluoleo.
13.	Halili	Tlp/Fax. 0401- 3193782
		halili_99@yahoo.com
		Faculty of Fisheries
		Univ. of Bung Hatta
14.	Yempita Efendi	JI. Sumatera Ulak Karang Padang
		yempitae@yahoo.co.id
		Regional Planning and Development
1 5		BAPPEDA Prop. Maluku
15.	Junus Matakena	JI. Raya Pattimura No 1 Ambon
		Telp. 0911 3522043
		jmatakena@hotmail.com
	Muhammad Banda	Hasanuddin University
16.		JI. P. Kemerdekaan Km 10, Makassar
	Selamat	
	Selamat	mbandas2006@yahooo.com
	Selamat	<u>mbandas2006@yahooo.com</u> Jl. Baru Perancak, Br. Dangin Berawa, Desa
17		
17.	Selamat Teja Arief	Jl. Baru Perancak, Br. Dangin Berawa, Desa
17.		JI. Baru Perancak, Br. Dangin Berawa, Desa Perancak, Negara, Jembrana, Bali 82251

	Siwi	Perancak, Negara, Jembrana, Bali 82251
	51001	Telp. 0365-44266/67
		Fax. 0365-44278
		Tronojoyo University
		JI. Raya Telang PO.BOX 2 Kamal Bangkalan
10	Zaipul Lidayah	Madura, Indonesia
19.	Zainul Hidayah	
		Telp. 031 3011146
		zain.hidayah99@gmail.com
		Pattimura Unversity
20.	Ferdy Pattikaihatu	JI. Ir. M. Putuhena-Ambon
		Telp. 0911-322626; Fax. 0911-322627
		ferdy_pattikayhatu@yahoo.com
		Department of Marine Science & Technology,
	Aninda Wisaksanti	Bogor Agricultural University.
21.	Rudiastuti	Marine Center Campus, FPIK-IPB Darmaga, Bogor
	Kodidstoll	16680, Indonesia. Tel/Fax: +62-251-8623644
		<u>viva.ninda@gmail.com</u>
		Department of Marine Science & Technology,
		Bogor Agricultural University.
22.	Riza Aitiando Pasaribu	Marine Center Campus, FPIK-IPB Darmaga, Bogor
		16680, Indonesia. Tel/Fax: +62-251-8623644
		<u>riza mariners@yahoo.co.id</u>
	Fina Mariany	Department of Marine Science & Technology,
		Bogor Agricultural University.
23.		Marine Center Campus, FPIK-IPB Darmaga, Bogor
20.		16680, Indonesia. Tel/Fax: +62-251-8623644
		finamariany@gmail.com
		Department of Marine Science & Technology,
		Bogor Agricultural University.
24.	Indra Verdian Karif	Marine Center Campus, FPIK-IPB Darmaga, Bogor
Z 1.		16680, Indonesia. Tel/Fax: +62-251-8623644
		pandekar_banten@yahoo.co.id
		Department of Marine Science & Technology,
		Bogor Agricultural University.
25.	Daniel Siahaan	Marine Center Campus, FPIK-IPB Darmaga, Bogor
∠J.		16680, Indonesia. Tel/Fax: +62-251-8623644
		daniel_jph_siahaan@yahoo.co.id
		Department of Marine Science & Technology,
07	Mochammad Agung	Bogor Agricultural University.
26.	Setya Aji	Marine Center Campus, FPIK-IPB Darmaga, Bogor
		16680, Indonesia. Tel/Fax: +62-251-8623644
		tiyok boyz@yahoo.com
~ 7		University of Riau
27	Rianto	Kampus Binawidya Km. 12,5 Kelurahan Simpang
		Baru Panam - Pekanbaru – Riau
		University of Riau
28	Aulia	Kampus Binawidya Km. 12,5 Kelurahan Simpang
		Baru Panam - Pekanbaru – Riau
		Ministry of Marine Affair and Fisheries
29	Vito Yuwono	DKP propinsi Kalimantan Timur
		Samarinda

	1	
		JIn. A.Yani. KM. 36, Banjarbaru
		Telepon/Fax: (0511) 477 2124
		Department of Marine Science & Technology,
31	Zulham A.H	Bogor Agricultural University.
•		Marine Center Campus, FPIK-IPB Darmaga, Bogor
		16680, Indonesia. Tel/Fax: +62-251-8623644
		Department of Marine Science & Technology,
32	Dwi Fajriyati Inaku	Bogor Agricultural University.
02	D wir ajnyan make	Marine Center Campus, FPIK-IPB Darmaga, Bogor
		16680, Indonesia. Tel/Fax: +62-251-8623644
		Khairun University
33	Jefry Bemba	JI. Gambesi Mania
		Ternate
		Department of Marine Science & Technology,
		Bogor Agricultural University.
34	Kaharuddin	Marine Center Campus, FPIK-IPB Darmaga, Bogor
		16680, Indonesia. Tel/Fax: +62-251-8623644
		<u>iklkahar@gmail.com</u>
		Department of Marine Science & Technology,
25		Bogor Agricultural University.
35	Wahyu A Hidayat	Marine Center Campus, FPIK-IPB Darmaga, Bogor
		16680, Indonesia. Tel/Fax: +62-251-8623644
		UIN Syarif Hidayatullah University
	Mardiansyah	JI. Ir. H. Juanda No. 95
36		Ciputat 15412, Jakarta
		Telepon: +62217493606
		Fax: +62217493315
		Department of Marine Science & Technology,
07		Bogor Agricultural University.
37	Sri Pujiyati	Marine Center Campus, FPIK-IPB Darmaga, Bogor
		16680, Indonesia. Tel/Fax: +62-251-8623644
		Department of Marine Science & Technology,
		Bogor Agricultural University.
38	Nyoman M. N. Natih	Marine Center Campus, FPIK-IPB Darmaga, Bogor
		16680, Indonesia. Tel/Fax: +62-251-8623644
		Ministry of Marine Affair and Fisheries
39	llham	JI. Medan Merdeka No. 16
		Jakarta, Indonesia
<u> </u>		Bureau of Meteorology, Climatology and
		Geophysics (BMKG)
40	Rini Eksawati	JI. Angkasa I, No.2 Kemayoran, Jakarta Pusat 10720
		Telp/Fax: +62 21 4246321/ +62 21 4246703.
		Ministry of Marine Affair and Fisheries
41	Rasidi	JI. Medan Merdeka No. 16
41		
		Jakarta, Indonsia
10	Erleveier	Ministry of Marine Affair and Fisheries
42	Erlania	JI. Medan Merdeka No. 16
		Jakarta, Indonsia
		Ministry of Marine Affair and Fisheries
43	Carlos Lisbon Sirait	Jl. Medan Merdeka No. 16
		Jakarta, Indonsia
44	Agus Sulaeman	Ministry of Marine Affair and Fisheries

r	l	
		Jl. Medan Merdeka No. 16 Jakarta, Indonsia
		Marine Center Campus, FPIK-IPB Darmaga, Bogor
45	Enda	
45	Endd	16680, Indonesia. Tel/Fax: +62-251-8623644
		Department of Marine Science & Technology,
		Bogor Agricultural University.
46	Hanum Khrisna Fauzia	Marine Center Campus, FPIK-IPB Darmaga, Bogor
		16680, Indonesia. Tel/Fax: +62-251-8623644
		princess_moonlit@yahoo.co.id
		Department of Marine Science & Technology,
		Bogor Agricultural University.
47	Coryelisabety Dianovita	Marine Center Campus, FPIK-IPB Darmaga, Bogor
		16680, Indonesia. Tel/Fax: +62-251-8623644
		<u>cory-ed@hotmail.com</u>
		Department of Marine Science & Technology,
	Windra Jumadi	Bogor Agricultural University.
48		Marine Center Campus, FPIK-IPB Darmaga, Bogor
		16680, Indonesia. Tel/Fax: +62-251-8623644
		windrajumadi@gmail.com
		Department of Marine Science & Technology,
10		Bogor Agricultural University.
49	Kaharuddin	Marine Center Campus, FPIK-IPB Darmaga, Bogor
		16680, Indonesia. Tel/Fax: +62-251-8623644
		iklkahar@gmail.com
	Wahyu A Hidayat	Department of Marine Science & Technology,
50		Bogor Agricultural University.
		Marine Center Campus, FPIK-IPB Darmaga, Bogor
		16680, Indonesia. Tel/Fax: +62-251-8623644
51	Nuryani Widagti	Jl. Baru Perancak, Br. Dangin Berawa, Desa Perancak, Negara, Jembrana, Bali 82251
51		Telp. 0365-44266/67; Fax. 0365-44278
		Ministry of Marine Affair and Fisheries
52	llham	JI. Medan Merdeka No. 16
52		Jakarta, Indonesia
		Ministry of Marine Affair and Fisheries
53	Rasidi	JI. Medan Merdeka No. 16
55	RUSIUI	Jakarta, Indonesia
		Ministry of Marine Affair and Fisheries
54	Erlania	JI. Medan Merdeka
54	Endrid	Jakarta, Indonesia

Funding sources outside the APN

1. Local government institution for transportation of participants: \$ 6,000

2. "Beasiswa Unggulan" Ministry of National Education US \$ 600

3. Department of Marine Science & Technology, Bogor Agricultural Univ U\$ 1,500 (inkind)

List of Young Scientists

 Ms. Aninda Wisaksanti Rudiastuti (Graduate Student) Department of Marine Science & Technology, Bogor Agricultural University. Marine Center Campus, FPIK-IPB Darmaga, Bogor 16680, Indonesia. Tel/Fax: +62-251-8623644 E-mail: <u>viva.ninda@gmail.com</u>

Aninda is currently in the research stage to complete the master's thesis on the topic of GIS for coastal marine fisheries management. In this project he was involved actively to conduct field studies, collecting field data and instructors to assist the training participants.

Short message from young scientist:

By actively involved in this project I have gained additional knowledge from competent experts in their field, such as from experts from Colorado University and Hokkaido University. Besides, I became more skilled because it actively contributed to participant training in data processing using GIS software. This project is very helpful to finish my thesis because it also could be more to obtain field data.

 (2) Dr. Mubarak (Lecturer and Researcher) Department of Fisheries Riau University Kampus Binawidya Km. 12.5 Pekanbaru – Riau Indonesia E-mail: <u>mubarakhalim@yahoo.com</u>

Short message:

After obtaining knowledge through this training, we can explain to the various parties in scientific forums on the impact of climate change on coastal regions and small islands. The benefits of training also accelerated the development of science, particularly in the field of maritime.

Because so much benefited from the training, it is still necessary for the subsequent exercises continued and necessary to establish a forum that can continue to coordinate the study conducted.

I am as a participant, expressed my gratitude to all parties (speakers, instructors, and APN), particularly Mr. Jonson who has given us the opportunity to participate as a participant in the training event.

(3) Mr. Eka Rosdiman (Planning and Regional Development Staf)
 Planning and Regional Development Agency
 Subang-West Java
 Jl. Dewi Sartika No. 2 Subang, Indonesia
 E-mail: <u>cakep_abiz_pisan@yahoo.com</u>

Short messange:

We are as the participants of training have received excellent training materials that can we apply for planning the development of coastal areas in our region. Should this training be developed in each region such as Sumatra, Java, Kalimantan, Sulawesi, Maluku, and Papua.

Glossary of Terms

APN	Asia Pacific Network for Global Research
ASTER	Advanced Spaceborne Thermal Emission and Reflection Radiometer
CVI	Coastal Vulnerability Index
DEM	Digital Elevation Model
GIS	Geographical Information System
GDM	Global Digital Elevation Model
ICCTF	Indonesian Climate Change Sectoral
SLR	Sea Level Rise
SRTM	Shuttle Radar Topography Mission
TOPEX	Topography Experiment

Appendix 5: Module of Training